

Tropical Cyclones Judy And Kevin, Preliminary Satellite-derived Assessment In Vanuatu



VANUATU

Penama, Malampa, Shefa, and Tefea Provinces



Status: Landslide, potentially affected road and damaged houses observed.

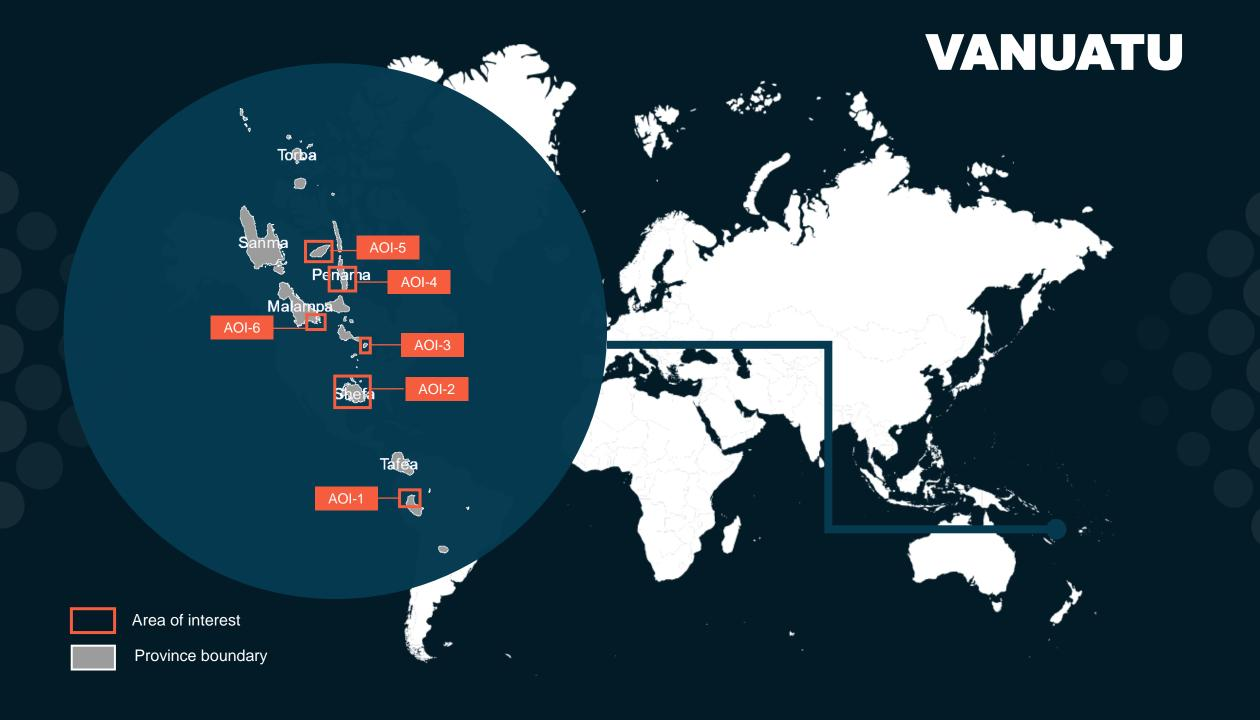


Further action(s): Continue monitoring









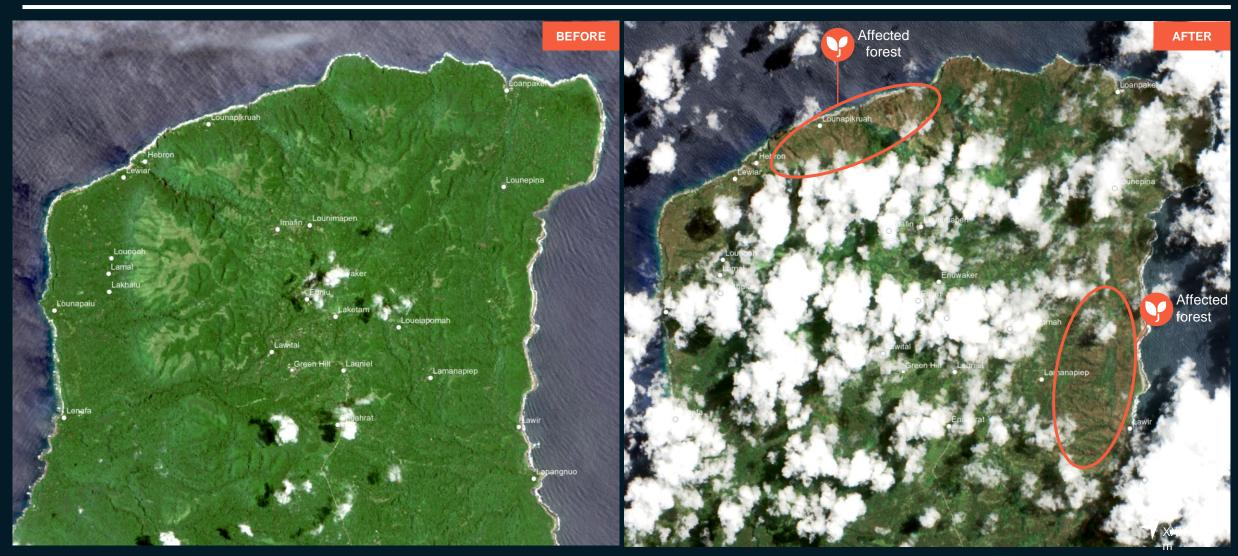
AOI 1 TANNA ISLAND, TAFEA PROVINCE

Image center: 169°18'4"E 19°21'47"S





Affected forest




AOI 1-1 TANNA ISLAND, WEST TANNA COUNCIL, TAFEA PROVINCE

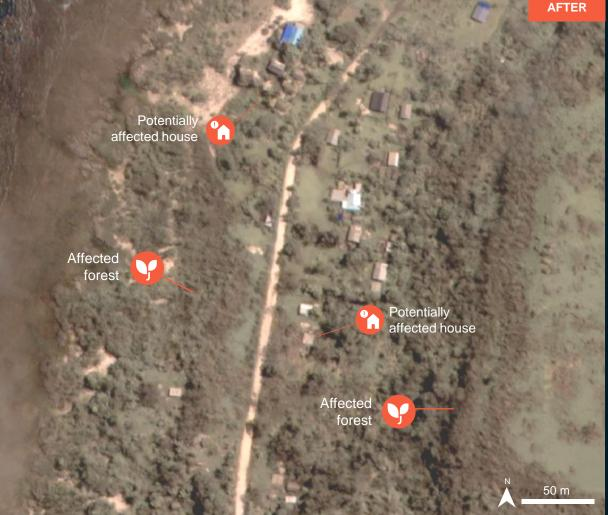
Image center: 169°13'36"E 19°26'7"S





Affected forest and potentially affected houses





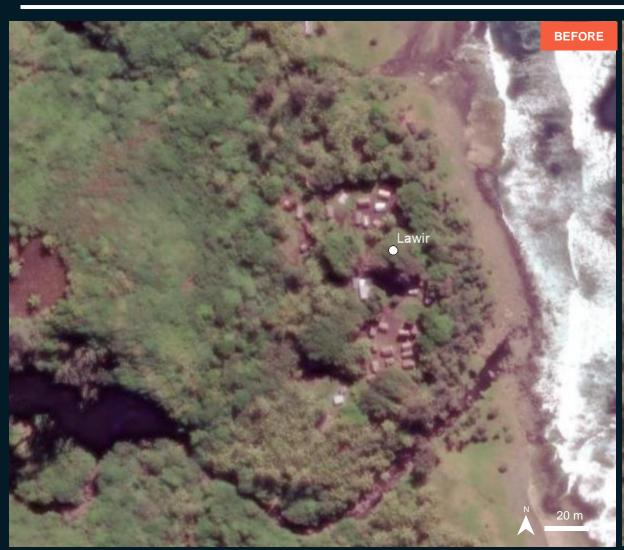
AOI 1-2 LAWIR VILLAGE, TANNA ISLAND, NORTH TANNA COUNCIL, TAFEA PROVINCE

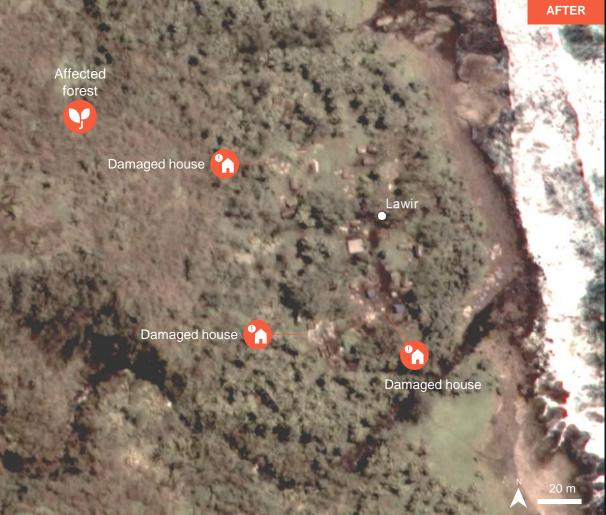
Image center: 169°20'39"E 19°23'22"S





Affected forest and damaged houses





AOI 2 EFATE ISLAND, SHEFA PROVINCE

Image center: 168°22'39.079"E 17°40'0.473"S





Affected forest over the entire island



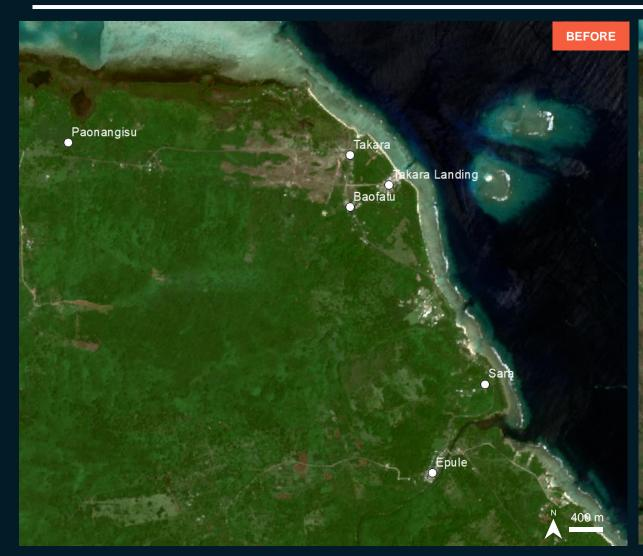
AOI 2 EFATE ISLAND, NORTH EFATE COUNCIL, SHEFA PROVINCE

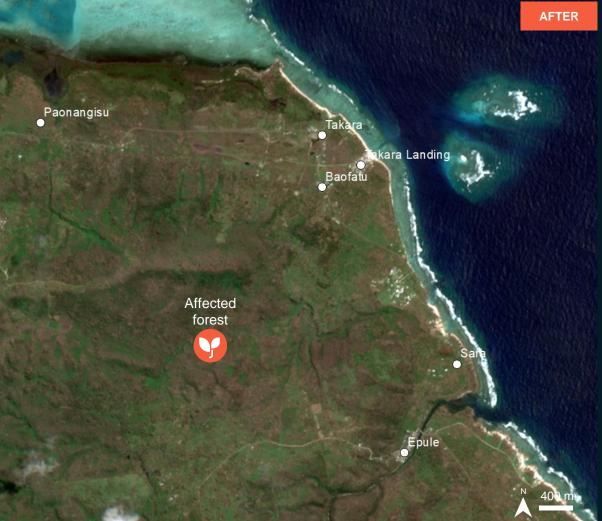
Affected forest

Image center: 168°26'38"E 17°33'12"S









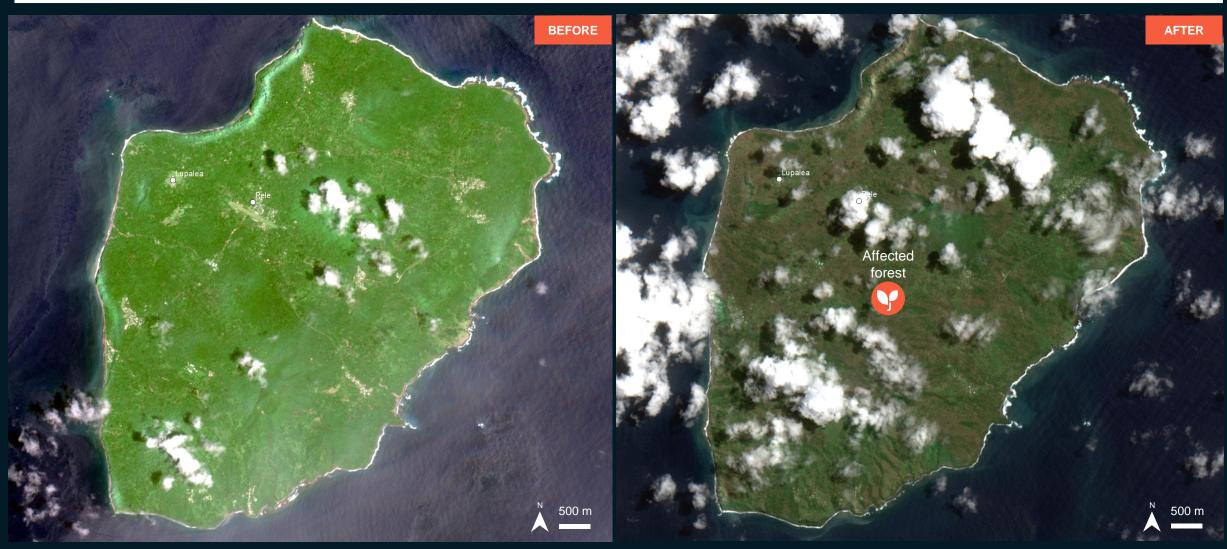
AOI 3 TONGOA ISLAND, SHEFA PROVINCE

Image center: 168°33'35"E 16°54'0"S





Affected forest over the entire island



AOI 4 SOUTH PENTECOST ISLAND, SOUTH PENTECOST, COUNCIL, PENAMA PROVINCE

Image center: 168°13'55"E 15°56'16"S





No visible affected forest





AOI 5 AMBAE ISLAND, WEST AMBAE COUNCIL, PENAMA PROVINCE

Ambae Island

UNOSAT

United Nations Satellite Centre

Landslide and affected shoreline



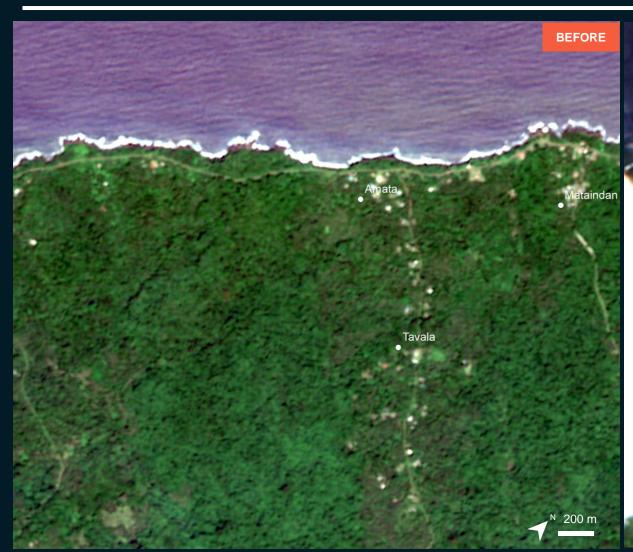
AOI 5-1 AMBAE ISLAND, WEST AMBAE COUNCIL, PENAMA PROVINCE

Image center: 167°42'52"E 15°23'47"S





Landslide and potentially affected road





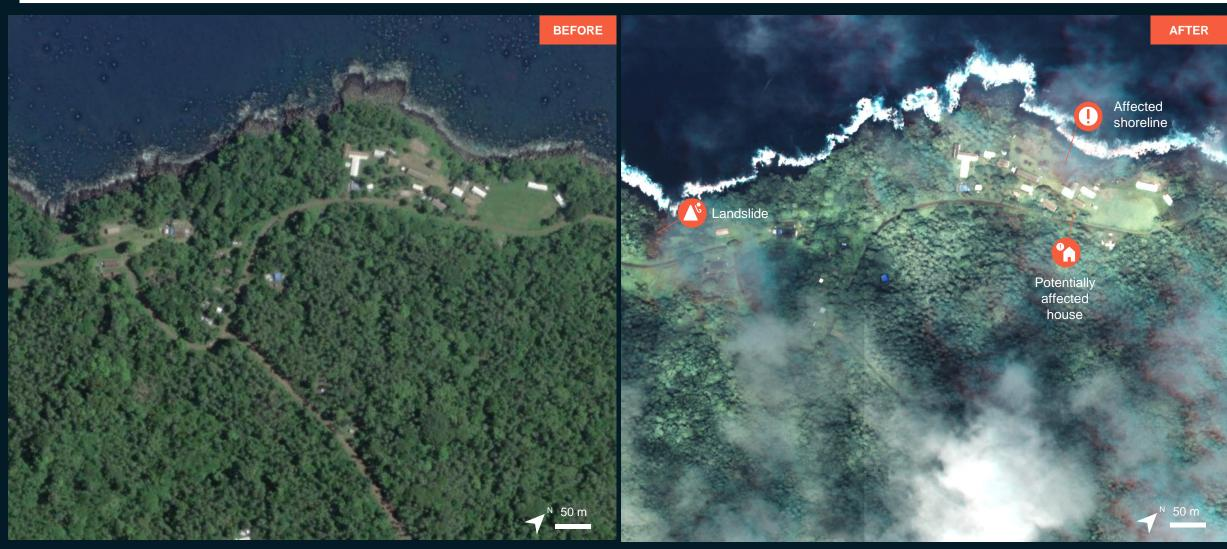
AOI 5-2 AMBAE ISLAND, WEST AMBAE COUNCIL, PENAMA PROVINCE

Image center: 167°44'39"E 15°22'1"S





Affected shoreline and potentially affected houses



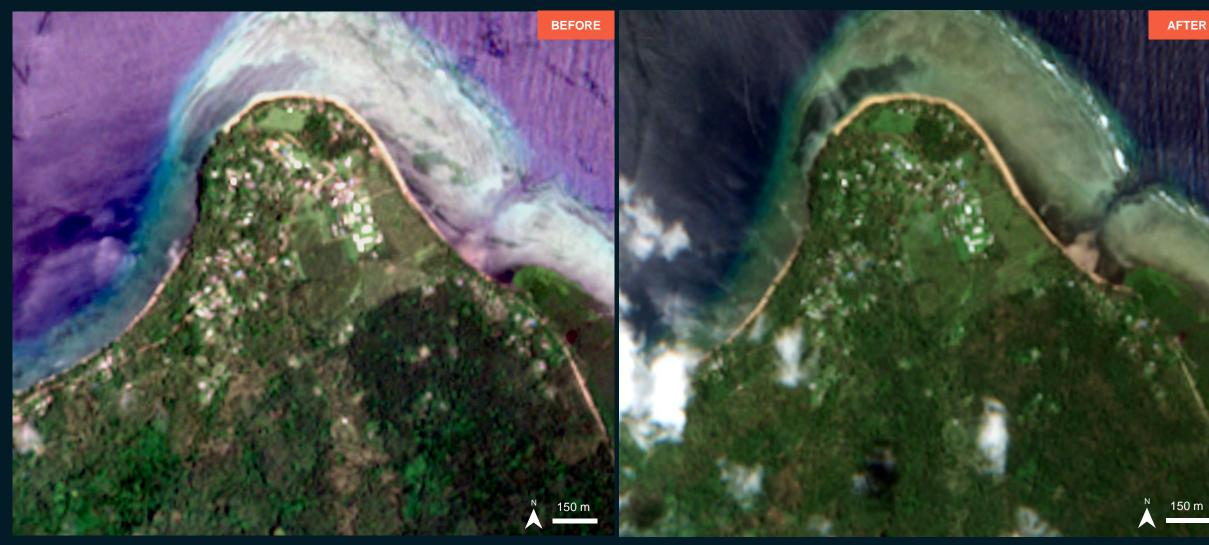
AOI 6-1 SOUTH MALEKULA COUNCIL, MALAMPA PROVINCE

Image center: 167°48'26"E 16°25'32"S





No visible affected forest



Sentinel-2 / 09 March 2023

AOI 6-2 SOUTH MALEKULA COUNCIL, MALAMPA PROVINCE

Image center: 167°49'52"E 16°31'28"S





Potentially affected shoreline





Summary Of Findings



Based on satellite images acquired on 04^{th,} 09th and 11th of March 2023, the findings are the following:

Tanna Island, Tafea Province;

- Widespread affected forest observed over Tanna Island;
- Potentially affected houses observed in West Tanna Council, Tafea Province;
- Widespread damaged houses observed in Lawir Village, Tanna Island, North Tanna Council, Tafea Province;

Efate Island, Shefa Province;

· Widepsread affected forest observed over Efate Island;

Tongoa Island, Shefa Province

Widespread affected forest observed over Tongoa Island;

South Pentecost Island, Penama Province

 No visible affected forest observed over cloud free areas in South Pentecost Island, South Pentecost Council, Penama Province;

Ambae Island, West Ambae Council, Penama Province;

- Landslide observed in Ambae Island, West Ambae Council, Penama Province;
- Affected shoreline observed in Ambae Island, West Ambae Council, Penama Province;
- Potentially affected road and potentially affected houses observed in Ambae Island, West Ambae Council, Penama Province :

Malekula Island, Malampa Province;

• Affected shoreline observed in South Malekula Council, Malampa Province;

COPYRIGHTS AND SOURCES



Data sources:

(1) Satellite Image (Post-event)

Satellite: Worldview-2

Acquisition date: 04 March 2023, 23:00 UTC

Resolution: 50 cm

Copyright: 2023 Digital Globe

Source: USGS

Satellite: Sentinel-2

Acquisition date: 09 March 2023, 23:09 UTC Acquisition date: 11 March 2023, 23:00 UTC

Resolution: 10 m

Copyright: Contains modified Copernicus Sentinel Data [2023]

Source: ESA

(2) Satellite Image (Pre-event)

Satellite: Worldview-2

Acquisition date: 6 May 2022

Resolution: 50 cm

Copyright: © 2022 DigitalGlobe, Inc., Longmont CO USA 80503

Source: ESRI Basemap

Satellite: Sentinel-2

Acquisition date: 10 April 2022, 23:08 UTC

Acquisition date: 04 December 2022, 23:09 UTC Acquisition date: 28 January 2023, 23:09 UTC Acquisition date: 14 February 2023, 23:00 UTC

Resolution: 10 m

Copyright: Contains modified Copernicus Sentinel Data [2023]

Source: ESA

(3) Ancillary data

Administrative boundaries: Secretarial of the Pacific Community (SPC), St atistics for Development Division and OCHA Office of the Pacific Islands

Analysis: United Nations Satellite Centre (UNOSAT)
Production: United Nations Satellite Centre (UNOSAT)







UNOSAT, United Nations Institute for Training and Research (UNITAR)
7 bis, Avenue de la Paix, CH-1202 Geneva 2, Switzerland

T +41 22 917 4720 E unosat@unitar.org www.unosat.org